

-

WITE CO

CRUCI SIX

AND NO

Johns





Government of Maharashtra

CSMC meeting 28th June 2019









Agenda at a glance

SI. No.	Component	Implementing Agency	No of Proposals	EWS DU	LIG Dus	Shops
1	АНР	Respective Urban Local Body	1	418	0	17
2	AHP under PPP	Respective Project Proponent	15	6324	1962	0
3	BLC	Respective Urban Local Body	35	18955	0	0
		Total	51	25697	1962	17
4	AHP (Correction in DPR)	PUNE BOARD	1	70	0	0
5	AHP under PPP (Ratification of DPR)	Respective Project Proponent	6	2208	930	0
		Total	7	2278	930	0
6		Annual Capacity Building Plan 2019-20				

PROGRESS OF PROJECTS



Verticals	Houses Approved	Work order			Completed 2360 3674 4,954					
		Issued	Foundation	Lintel	Roof Casted	Total				
ISSR	2,23,237	69,548	-	-	-	-	2360			
AHP	4 , 20 , 006	42,582	10,795	2,817	2,913	-	3674			
BLC (N/E)	1,54,753	23,975	6,710	2,816	-	-	4,954			
CLSS Till 28.06.2019, upfront subsidy of Rs 3806.10 Cr. released to 1,62,186 beneficiaries.										

Projects under AHP

Construction of 418 EWS DU's+ 17 shops on S No105/A(p), 106/c at Raavtale, Tq Chiplun Dist Ratnagiri

Rs. In Lakhs

Name of Scheme	Name of City / Impl.)f Dus	Housing	Proje Infra	ect Cost Others	Total	Gol Share	GoM Share	I/A Share	Benefici ary Share
	Agency										
Construction of 418 EWS DU's+	Konkan Board	EWS	418				4890.6				
17 shops on S No105/A(p),	Mhada	LIG	0								
106/c at		MIG						627	418	0	3845.6
Raavtale, Tq Chiplun Dist		Shops	17								
Chiplun Dist Ratnagiri	-	Total	418	0.0	0.0	0.0	0.0				

Construction of 418 EWS DU's+ 17 shops on S No105/A(p), 106/c at Raavtale, Tq Chiplun Dist Ratnagiri

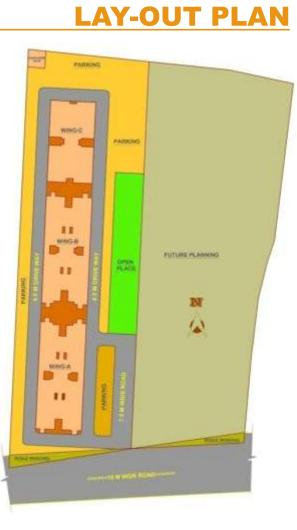
	PROJE	CT IN	FORM	MATIC	DN					
				_						
Carpet Area sq.mt. Of EWS		Sale Pri	ice (wi	<u>th out G</u>	iovt. Gr	ant)		11.7		
Area of Land:		Sale Price (with Gol, GoM, ULB Grant) 9.2								
Ownership of Land:	Land is owne	d by kor	nkan B	oard						
Reservation on Land:	Resident	ial	Sale P	rice Rat	e/Sq.m	. of CA				
No. of EWS beneficiaries cov	Gen	SC	ST	OBC	Other	Total	Min	ority		
project:										
Whether the provisions of Civ	ic infrastructu	ire has l	been n	nade as	per app	olicable	State I	norms/ (PHEEO	
norms/ IS code / NBC?										
i) Water Supply (Yes / No)		Yes								
ii) Sewerage (Yes / No)					١	Yes				
iii) Road (Yes / No)					١	Yes				
iv) Storm water drain (Yes / N	o)	Yes								
v) External Electrification (Yes	5 / No)	Yes								
vi) Solid waste management (Yes									
vii) Any other, Specify)										

Projects under AHP / PPP

Construction of 84 EWS and 156 LIG on Kh.No.14, Ph.No.15, Mouza-Bhilgaon, Tah.-Kamptee, Dist. -Nagpur

Google Image





Construction of 84 EWS and 156 LIG on Kh.No.14, Ph.No.15, Mouza-Bhilgaon, Tah.-Kamptee, Dist. -Nagpur



DETAILS OF EWS-1 UNIT

SR NO.	PARTICUL	CARPET AREA	TOTAL BUILT UP AREA
	ARS	SQ.MT.	SQ.MT.
1	EWS 1	28.16	46.06



DETAILS O	F EWS-2 UNIT		
SR NO.	PARTICUL ARS	CARPET AREA SQ.MT.	TOTAL BUILT UP AREA SQ.MT.
2	EWS 2	29.95	46.78



DETAILS	DETAILS OF EWS-3 UNIT										
SR NO.	PARTICU LARS	CARPET AREA SQ.MT.	TOTAL BUILT UP AREA SQ.MT.								
3	EWS 3	29.62	47.91								

Construction of 84 EWS and 156 LIG on Kh.No.14, Ph.No.15, Mouza-Bhilgaon, Tah.-Kamptee, Dist. -Nagpur

Rs. In Lakhs

Name of Scheme	Name of City /)f Dus		Proje	ect Cost		Gol Share	GoM Share	I/A Share	Benefici ary
	Impl. Agency			Housing	Infra	Others	Total				Share
Construction of 84 EWS and 156	H.B.A Construc	EWS	84				1084.6				
LIG on Kh.No.14,	tion Co.	LIG	156								
Ph.No.15, Mouza- Bhilgaon, Tah	Pvt. Ltd.	MIG						126	84	0	874.6
Kamptee, Dist Nagpur		HIG									
		Total	240	0.0	0.0	0.0	0.0				

	PROJE	CT IN	FORM		DN				
Carpet Area sq.mt. Of EWS	28.16 - 29.62	Sale Pr	ice (wi	<u>th out G</u>	<u>fovt. Gr</u>	ant)		12.91	
Area of Land:		Sale Pr	ice (wi	th Gol, (GoM, U	LB Grar	nt)	10.41	
Ownership of Land:	land is owned	d by pro	ject pr	oponan	t - H.B.A	A. Const	tructior	n Co. Pvt	. Ltd.
Reservation on Land:	Resident	ial	Sale P	rice Rat		. of CA			
No. of EWS beneficiaries cov	Gen	SC	ST	OBC	Other	Total	Min	ority	
project:									
Whether the provisions of Civ	ic infrastructu	ire has l	been n	nade as	per app	olicable	State r	norms/ C	PHEEO
norms/ IS code / NBC?									
i) Water Supply (Yes / No)		Yes							
ii) Sewerage (Yes / No)					١	ſes			
iii) Road (Yes / No)					١	ſes			
iv) Storm water drain (Yes / N	o)				١	ſes			
v) External Electrification (Yes				١	ſes				
vi) Solid waste management (١	ſes				
vii) Any other, Specify)									

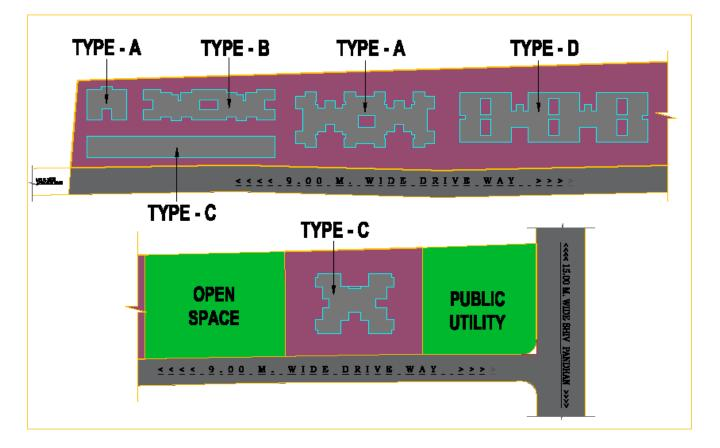
<u>4: Construction of 120 EWS and 40 LIG on</u> <u>Kh.No.182, Ph.No.74, Mouza-Borkhedi, Tah.-</u> <u>Nagpur(Rural), Dist. -Nagpur</u>

Construction of 120 EWS and 40 LIG on Kh.No.182, Ph.No.74, Mouza-Borkhedi, Tah.-Nagpur(Rural), Dist. -Nagpur

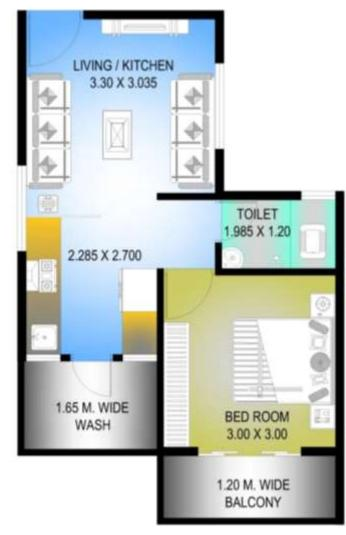
GOOOFLE IMAGE

LAY-OUT PLAN





AFFORDABLE HOUSING PARTNERSHIP AT KH.NO.-182, PH.NO.-74, MOUZA-BORKHEDI, TAH.-NAGPUR(RURAL), DIST.-NAGPUR Construction of 120 EWS and 40 LIG on Kh.No.182, Ph.No.74, Mouza-Borkhedi, Tah.-Nagpur(Rural), Dist. -Nagpur



Construction of 120 EWS and 40 LIG on Kh.No.182, Ph.No.74, Mouza-Borkhedi, Tah.-Nagpur(Rural), Dist. -Nagpur

Name of Benefici City Project Cost I/A Gol GoM Name of Scheme No. Of Dus / ary Share Share Share Share Impl. Housing Infra Others Total Agency Construction of Pushkar EWS 120 1284.0 120 EWS and 40 Homes LIG on Kh.No.182, Pvt. Ltd. LIG 40 Ph.No.74, Mouza-MIG Borkhedi, Tah.-180 120 0 984.0 Nagpur(Rural), HIG Dist. -Nagpur 160 Total 0.0 0.0 1284.0 0.0

Rs. In Lakhs

	PROJE	CT IN	FORM	MATIC	N					
Carpet Area sq.mt. Of EWS	29.82	Sale Pri	ice (wi		10.7					
Area of Land:		Sale Price (with Gol, GoM, ULB Grant) 8.2								
Ownership of Land:	land is owned	d by pro	ject pr	oponant	t - Push	kar Hor	nes Pvt	t. Ltd.		
Reservation on Land:	Resident	ial	Sale P	rice Rat	e/Sq.m	. of CA				
No. of EWS beneficiaries cov	Gen	SC	ST	OBC	Other	Total	Min	ority		
project:										
Whether the provisions of Civ	ic infrastructu	ire has l	been n	nade as	per app	olicable	State r	norms/C	PHEEO	
norms/ IS code / NBC?										
i) Water Supply (Yes / No)		Yes								
ii) Sewerage (Yes / No)		Yes								
iii) Road (Yes / No)					١	ſes				
iv) Storm water drain (Yes / N	o)				١	ſes				
v) External Electrification (Yes	5 / No)				١	ſes				
vi) Solid waste management (Yes									
vii) Any other, Specify)										

5: Construction of 16EWS and 32 LIG on Kh.No.78/3 Ph.No.37Mouza-Hudkeshwar (Bk)Tah.-Nagpur(Urban), Dist. -Nagpur Construction of 16EWS and 32 LIG on Kh.No.78/3 Ph.No.37Mouza-Hudkeshwar (Bk)Tah.-Nagpur(Urban), Dist. -Nagpur

GOOGLE MAP







Construction of 16EWS and 32 LIG on Kh.No.78/3 Ph.No.37Mouza-Hudkeshwar (Bk) Tah.-Nagpur(Urban), Dist. - Nagpur

								-			. III LAKIIS
Name of Scheme	Name of City /		of Dus		Project Cost				GoM Share	I/A Share	Benefici ary
	Impl.			Housing	Infra	Others	Total				Share
	Agency										
Construction of	Deoratn	EWS	16				221.9				
16EWS and 32	а							-			
LIG on	Infrastru	LIG	32								
Kh.No.78/3 Ph.No.37Mouza-	cture Pvt Ltd.	MIG						24	16	0	181.9
Hudkeshwar (Bk)Tah		HIG									
Nagpur(Urban), DistNagpur		Total	48	0.0	0.0	0.0	221.9				

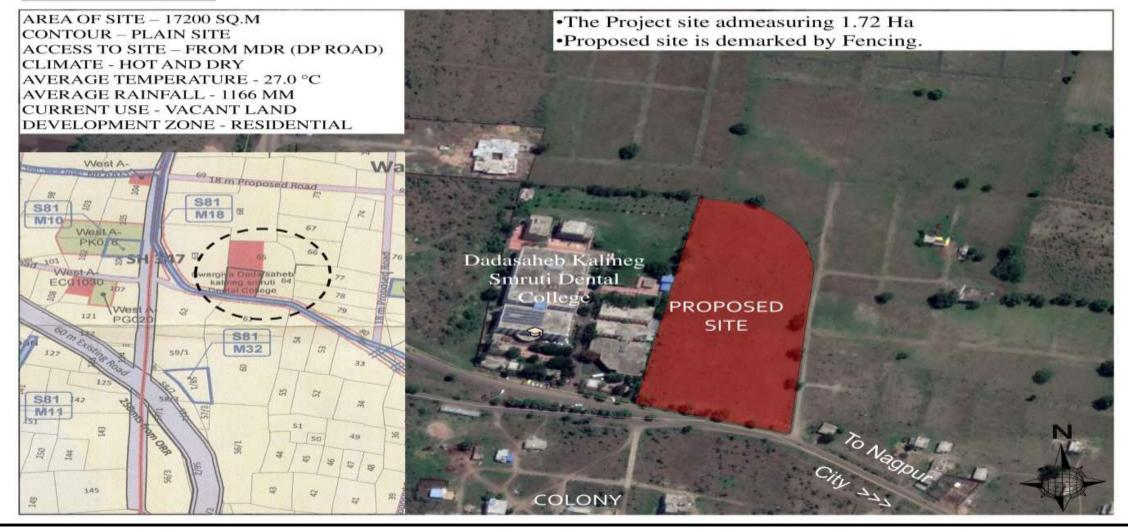
Rs. In Lakhs

Construction of 16EWS and 32 LIG on Kh.No.78/3 Ph.No.37Mouza-Hudkeshwar (Bk)Tah.-Nagpur(Urban), Dist. – Nagpur

	PROJE	CT IN	FOR	MATIC	DN				
Carpet Area sq.mt. Of EWS	29.8	Sale Pri	ice (wi		13.87				
Area of Land:	1286.86	Sale Pri	ice (wi	th Gol,	GoM, U	LB Grar	nt)	11.37	
Ownership of Land:	land is owned	d by pro	ject pr	oponan	t				
Reservation on Land:	Resident	ial	Sale F	rice Rat		. of CA			
No. of EWS beneficiaries cov	Gen	SC	ST	OBC	Other	Total	Min	ority	
project:									
Whether the provisions of Civ	ic infrastructu	ire has l	been r	nade as	per app	olicable	State r	norms/ C	PHEEO
norms/ IS code / NBC?									
i) Water Supply (Yes / No)		Yes							
ii) Sewerage (Yes / No)					١	ſes			
iii) Road (Yes / No)					١	ſes			
iv) Storm water drain (Yes / N	o)				١	ſes			
v) External Electrification (Yes	5 / No)				١	ſes			
vi) Solid waste management (Yes								
vii) Any other, Specify)									

LOCATION OF SITE OF DP & GOOGLE MAP

Site Assessment:



LOCATION OF SITE ON DP

LOCATION OF SITE ON GOOGLE MAP

SITE PHOTOGRAPHS

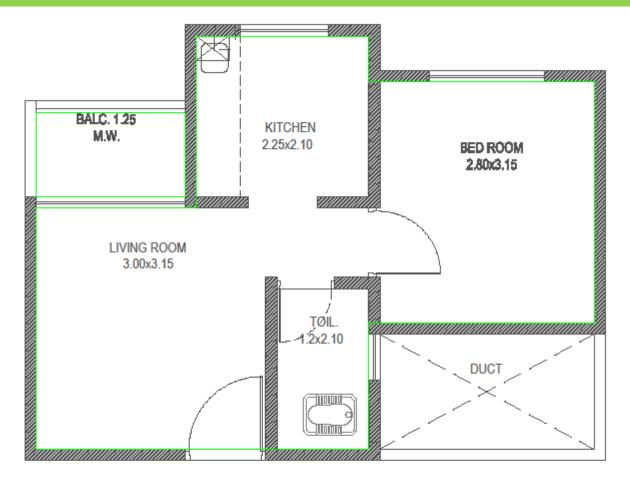


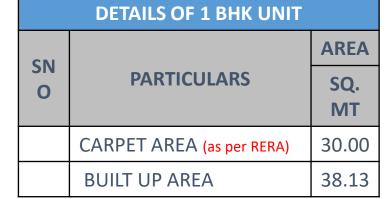






EWS UNIT – 1 BHK





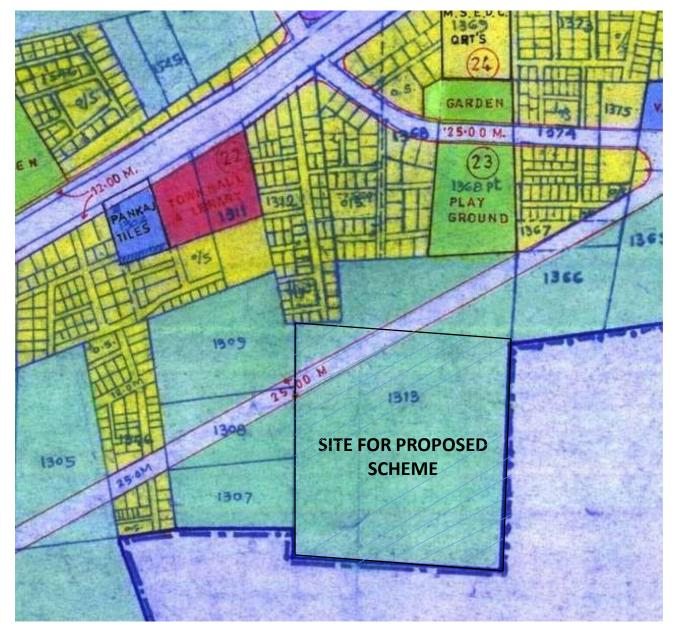
TYPICAL FLR. PLAN

(BLDG. TYPE - 'A')

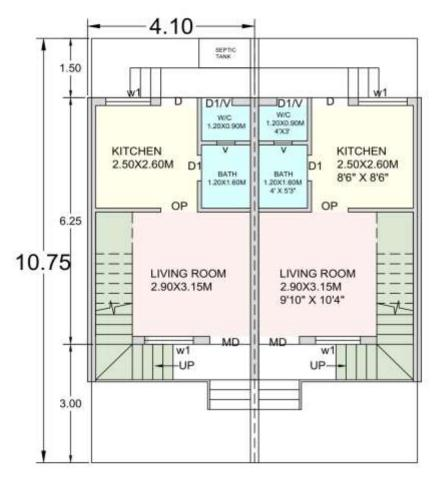
										Rs	. In Lakhs
Name of Scheme	Name of City /)f Dus		Proje	ect Cost		Gol Share	GoM Share	I/A Share	Benefici ary
	Impl. Agency			Housing	Infra	Others	Total				Share
Construction of 192 EWS, 176 LIG-	R K Associat	EWS	192				2378.9				
1, 128 LIG-2 on	es	LIG	304								
gut no, 64/1,65/1 at Wandongari		MIG						288	192	0	1898.9
Tal. Hingana, Nagpur.		HIG									
		Total	496	0.0	0.0	0.0	2378.9				

PROJECT INFORMATION										
Carpet Area sq.mt. Of EWS	30	Sale Pr	ice (wi	th out G	Govt. Gr	ant)		12.39		
Area of Land:	17200 Sq mtr	Sale Pr	ice (wi	th Gol,	GoM, U	LB Grar	nt)	9.89		
Ownership of Land:	land is owned	by proj	ect pro	oponant	- R. K. /	Associa	tes			
Reservation on Land:	Residenti	al	Sale P	rice Rat	e/Sq.m	. of CA				
No. of EWS beneficiaries covered in the			SC	ST	OBC	Other	Total	Min	ority	
project:										
Whether the provisions of Civ	re has been made as per applicable State norms/ CPHEEO									
norms/ IS code / NBC?										
i) Water Supply (Yes / No)		Yes								
ii) Sewerage (Yes / No)		Yes								
iii) Road (Yes / No)		Yes								
iv) Storm water drain (Yes / No)			Yes							
v) External Electrification (Yes / No)			Yes							
vi) Solid waste management (Yes									
vii) Any other, Specify)										

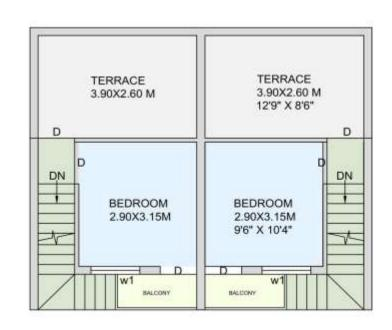
7: Construction of 154 DU's under Ews and 200 Du's under LIG at Gut No 1313/1/2/3/4/5at amalner Dist jalgaon Construction of 154 DU's under Ews and 200 Du's under LIG at Gut No 1313/1/2/3/4/5at amalner Dist jalgaon



PART DP OF AMALNER CITY



GROUND FLOOR PLAN(1:100)



FIRST FLOOR PLAN(1:100)

BUILT UP AREA	= 36.30SQM (390 SQ Ft)
CARPET AREA	= 29.01 SQM (312 SQ Ft)
PLOT AREA	= 44.07 SQM (474 SQ Ft)

BUILDING PLAN EWS

Construction of 154 DU's under Ews and 200 Du's under LIG at Gut No 1313/1/2/3/4/5at amalner Dist jalgaon



LAYOUT PLAN

Rs. In Lakhs

Name of Scheme	Name of City / Impl.	No. C)f Dus	Housing	Proje Infra	ect Cost Others	Total	Gol Share	GoM Share	I/A Share	Benefici ary Share
Construction of 154 DU's under Ews and 200 Du's under LIG at Gut No 1313/1/2/3/4/5at amalner Dist jalgaon	Amalner	EWS LIG MIG HIG	200	0.0	0.0	0.0	1273.6	231	154	0	888.6

PROJECT INFORMATION											
Carpet Area sq.mt. Of EWS 29.01		Sale Pr	<u>ice (wi</u>	8.27							
Area of Land:	5.91 H	Sale Pr	ice (wi	5.77							
Ownership of Land:	land is owned	by proj	by project proponant - Kalaguru Builders & Devlopers								
Reservation on Land:	Green zone	within	Sale P	rice Rat	e/Sq.m	. of CA					
	Municipal co	ouncil									
	Amalne										
No. of EWS beneficiaries covered in the			SC	ST	OBC	Other	Total	Min	ority		
project:			I			<u> </u>					
Whether the provisions of Civ	ic infrastructu	re has been made as per applicable State norms/ CPHEEO									
norms/ IS code / NBC?											
i) Water Supply (Yes / No)		Yes									
ii) Sewerage (Yes / No)		Yes									
iii) Road (Yes / No)			Yes								
iv) Storm water drain (Yes / No)			Yes								
v) External Electrification (Yes / No)			Yes								
vi) Solid waste management (Yes / No)			Yes								
vii) Any other, Specify)											

8: Construction of 500 EWS and 280 LIG, on S.No.74/1,77/1,80/16/U,80/16,73/2,80/16/a/1 & 80/16/a/6 at Temghar, Bhivandi, **Location Map of Proposed Project**



Location and Site Access to Site:

✓The proposed site is located within the limit of Bhiwandi Nizampur City Municipal Corporation (B.N.C.M.C.) at Village Bhadwad.

 \checkmark As per sanctioned DP site falls under Residential Zone.

✓ The access to the proposed site is approximately at a distance of 800m NE direction on Bhadwad Road connected from Main Arterial Road popularly known as Bhiwandi – Kalyan Road.

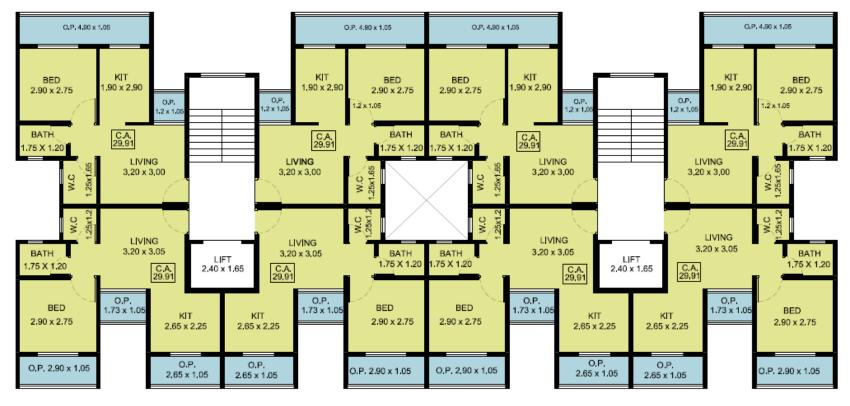


Construction of 500 EWS and 280 LIG, on S.No.74/1,77/1,80/16/U,80/16,73/2,80/16/a/1 & 80/16/a/6 at Temphar, Bhivandi,



Site Plan

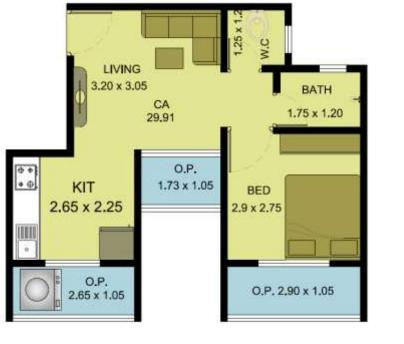
Project Details



TYPICAL FLOOR PLAN

Project Details





TYPE - A

TYPE - B

Rs. In Lakhs

Name of Scheme	Name of City /	No. C)f Dus		Proje	ect Cost		Gol Share	GoM Share	I/A Share	Benefici ary Share
	Impl. Agency			Housing	Infra	Others	Total				
Construction of 500 EWS and	M/s Sun Realtors	EWS	400				5992.0				
280 LIG, on	Bhivandi	LIG	280								
S.No.74/1,77/1,8 0/16/U,80/16,73/		MIG						600	400	0	4992.0
2,80/16/a/1 & 80/16/a/6 at		HIG									
Temghar, Bhivandi,		Total	680	0.0	0.0	0.0	5992.0				

	PROJECT INFORMATION											
Carpot Aroa ca mt. Of ENVS	8361 Sq. Mtr	Sala Dr	ico (mi	th out C	out Cr	2 m+)		14.98				
Carpet Area sq.mt. Of EWS Area of Land:			•	<u>th out G</u> th Gol, (n+)	12.48				
Ownership of Land:	The Developm		•	-	-		•	_	and by			
o whership of Land.	way of develo	-				-			ana by			
		pinent										
Reservation on Land: Residential Sale Price Rate/Sq.m. of CA												
No. of EWS beneficiaries cov	vered in the	Gen	SC	ST	OBC	Other	Total	Min	ority			
project:			<u> </u>									
Whether the provisions of Civ	ic infrastructu	re has k	been m	ade as p	per app	licable	State n	orms/ CI	PHEEO			
norms/ IS code / NBC?												
i) Water Supply (Yes / No)					١	ſes						
ii) Sewerage (Yes / No)					١	Yes						
iii) Road (Yes / No)					Ň	Yes						
iv) Storm water drain (Yes / N	o)				١	Yes						
v) External Electrification (Yes	5 / No)	Yes										
vi) Solid waste management (Yes / No)				١	ſes						
vii) Any other, Specify)	vii) Any other, Specify)											

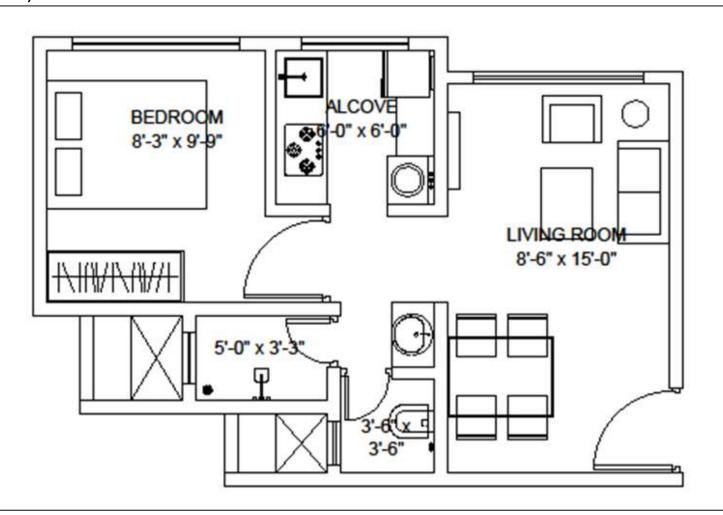
9: Construction of 996 EWS Dus, 1120 LIG Dus at S. No. 162/A(part), 63/0, 666/2, 236/0 at Dhansar located in Panvel District Raigad.

Construction of 996 EWS Dus, 1120 LIG Dus at S. No. 162/A(part), 63/0, 666/2, 236/0 at Dhansar located in Panvel District Raigad.

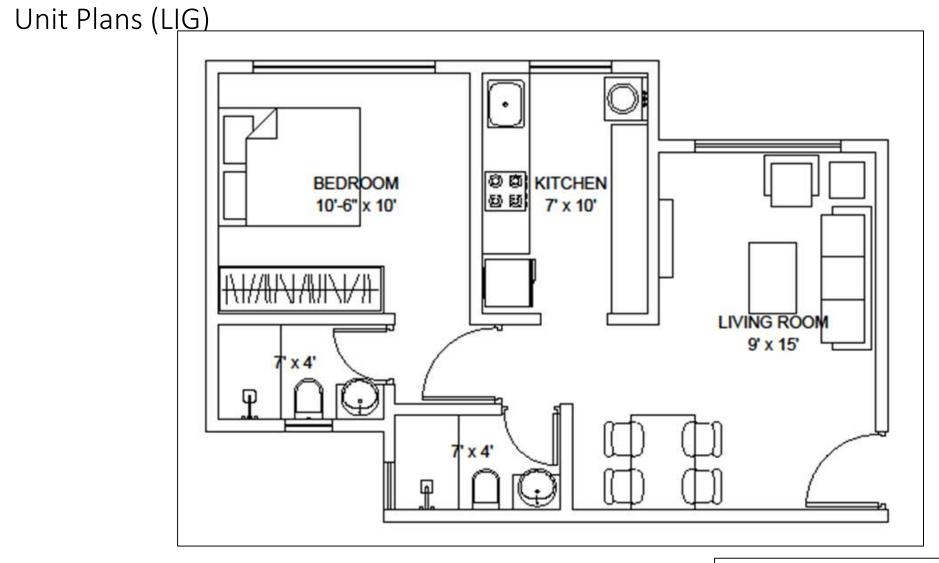


Construction of 996 EWS Dus, 1120 LIG Dus at S. No. 162/A(part), 63/0, 666/2, 236/0 at Dhansar located in Panvel District Raigad.

Unit Plans (EWS)



1 BHK (EWS) RERA Carpet Area: 29.91 sqm



1 BHK (LIG) RERA Carpet Area: 41 sqm

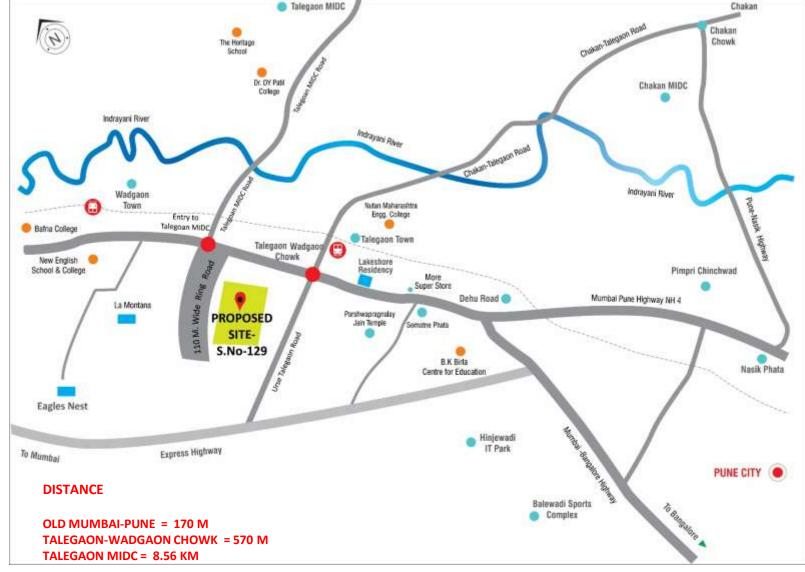
Rs. In Lakhs

Name of Scheme	Name of City /	No. C)f Dus		Proje	ect Cost		Gol Share	GoM Share	I/A Share	Beneficiar y Share
	Impl. Agency			Housing	Infra	Others	Total				
Construction of 996 EWS Dus,	M/s. Navi	EWS	996				20916.0				
1120 LIG Dus at	Mumbai	LIG	240								
S. No. 162/A(part),	Realtors Pvt. Ltd.	MIG						1494	996	0	18426.0
63/0, 666/2, 236/0 at Dhansar		HIG									
located in Panvel District Raigad.		Total	1236	0.0	0.0	0.0	20916.0				

	PROJE	CT INI	FORM	ΛΑΤΙΟ	N				
	29.91							21	
Carpet Area sq.mt. Of EWS		Sale Pr							
Area of Land:	30516 Sq Mtr		-				-	18.5	- .
Ownership of Land:	:- M/s. I	Navi Mi	imbai F	Realtors	Pvt.				
Reservation on Land:	U2- Reside	ntial	Sale F	Price Rat	e/Sq.m	of CA			
	Zone.								
No. of EWS beneficiaries co	vered in the	Gen	SC	ST	OBC	Other	Total	Min	ority
project:			<u>I</u>	<u></u>	<u></u>			<u></u>	
Whether the provisions of Civ	ic infrastructur	re has b	een m	ade as j	ber app	licable	State n	orms/ CF	PHEEO
norms/ IS code / NBC?									
i) Water Supply (Yes / No)					١	/es			
ii) Sewerage (Yes / No)					١	/es			
iii) Road (Yes / No)					١	/es			
iv) Storm water drain (Yes / N	o)				١	/es			
v) External Electrification (Yes	5 / No)	Yes							
vi) Solid waste management (١	/es			
vii) Any other, Specify)									

10 : Construction of 678 EWS Dus , 163 LIG on S. No. 129(part) at Village Wadgaon Taluka Maval, Dist. Pune






LOCATION MAP

Construction of 678 EWS Dus, 163 LIG on S. No. 129(part) at Village Wadgaon Taluka Maval, Dist. Pune





NO.OF UNITS	
TOTAL UNI	TS = 1139
EWS	= 515
LIG	= 163
TOTAL PMA	Y = 678
FREESALE	= 461

LAYOUT PLAN

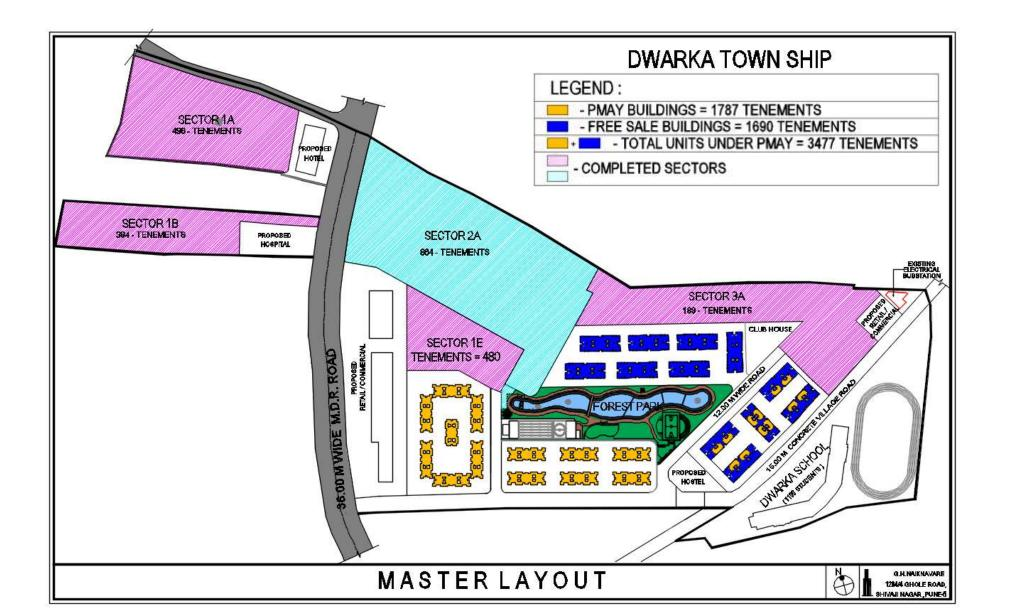
Rs. In Lakhs

Name of Scheme	Name of City /)f Dus		Proje	ect Cost		Gol Share	GoM Share	I/A Share	Benefici ary Share
	Impl. Agency			Housing	Infra	Others	Total				
Construction of 678 EWS Dus,	M/s. Naiknav	EWS	515				6195.5				
163 LIG on S. No. 129(part) at	are Townshi	LIG	163								
Village Wadgaon	p LLP.	MIG						773	515	0	4908.0
Taluka Maval, Dist. Pune		HIG									
		Total	678	0.0	0.0	0.0	6195.5				

	PROJE		FORM	ΛΑΤΙΟ	N					
Carpet Area sq.mt. Of EWS		Sale Pr	ice (wi	th out G	iovt. Gra	ant)		12.03		
Area of Land:		Sale Price (with Gol, GoM, ULB Grant) 9.53								
Ownership of Land:	Land is owned	by pro	ject pr	oponant	- M/s. I	NaikNav	/are To	wnship	LLP	
Reservation on Land:	Residential within limi Wadgaon M Nagar Panch	t of Iaval	Sale P	rice Rat	e/Sq.m	of CA				
No. of EWS beneficiaries cov	vered in the	Gen	SC	ST	OBC	Other	Total	Min	ority	
project:										
Whether the provisions of Civ	ic infrastructur	re has b	een m	ade as p	per app	licable	State n	orms/ Cl	PHEEO	
norms/ IS code / NBC?										
i) Water Supply (Yes / No)					١	/es				
ii) Sewerage (Yes / No)					١	/es				
iii) Road (Yes / No)					٢	/es				
iv) Storm water drain (Yes / N	o)				١	/es				
v) External Electrification (Yes	5 / No)	Yes								
vi) Solid waste management (Yes / No)				١	/es				
vii) Any other, Specify)										

DWARKA- MHALUNGE, CHAKAN





		-		-							S. III LAKIIS
Name of Scheme	Name of City /)f Dus		Proje	ect Cost		Gol Share	GoM Share	I/A Share	Beneficia ry Share
	Impl.			Housing	Infra	Others	Total				,
	Agency										
Construction of	M/s.	EWS	1787				22087.3				
1787 EWS Dus,	NaikNav										
264 LIG on Gut	are	LIG	264								
No. 88, 90, 91,	Housing										
92, 93, 94, 95,	Develop	MIG						2681	1787	0	17619.8
96, 97, 113/2,	ments								1/0/	Ũ	1/01010
124, 125,	Pvt. Ltd.	HIG									
126(part), 127, 128/1, 128/2.128/3.1		Total	2051	0.0	0.0	0.0	22087.3				

Rs. In Lakhs

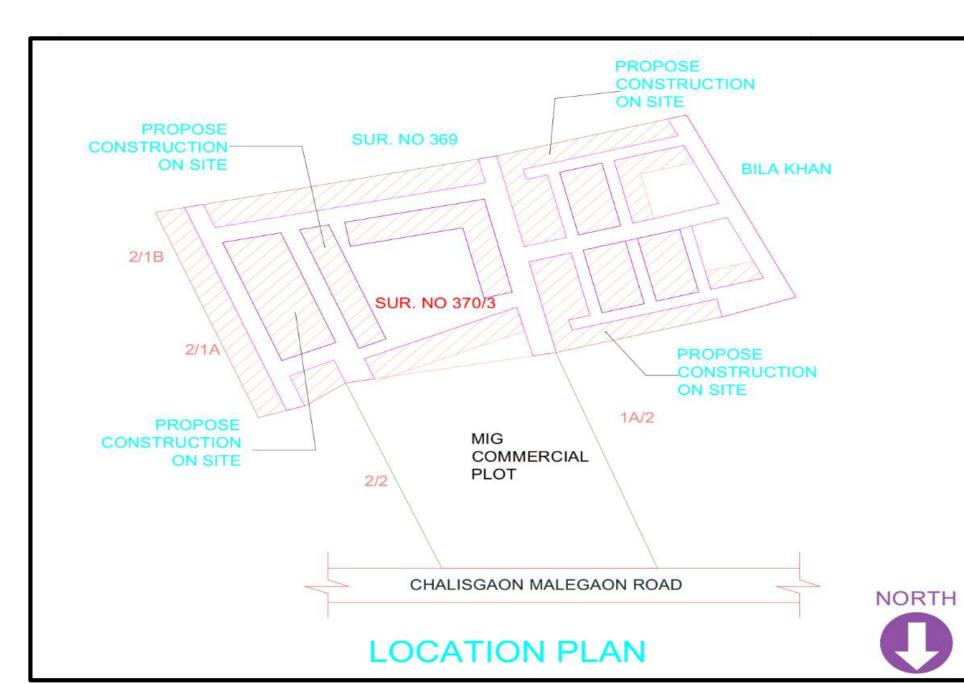
	PROJE	CT IN	FORN	ΛΑΤΙΟ	N				
Carpet Area sq.mt. Of EWS		Sale Pr	<u>ice (wi</u>	<u>th out G</u>	Govt. Gr	ant)		12.36	
Area of Land:		Sale Pr	ice (wi	th Gol,	GoM, U	LB Grar	nt)	9.86	
Ownership of Land:	Land is owned	l by pro	ject pro	oponant	t- M/s. I	NaikNav	vare To	wnship	LLP
Reservation on Land:	Residential	Zone	Sale P	rice Rat	te/Sq.m	. of CA			
No. of EWS beneficiaries cov	vered in the	Gen	SC	ST	OBC	Other	Total	Min	ority
project:					•				
Whether the provisions of Civ	ic infrastructu	re has k	been m	ade as	per app	licable	State n	orms/ C	PHEEO
norms/ IS code / NBC?									
i) Water Supply (Yes / No)					Y	Yes			
ii) Sewerage (Yes / No)					Y	ſes			
iii) Road (Yes / No)					Y	Yes			
iv) Storm water drain (Yes / N	o)				Y	ſes			
v) External Electrification (Yes	5 / No)	Yes							
vi) Solid waste management (Yes / No)				Ŋ	Yes			
vii) Any other, Specify)									

12 : Construction of 108 EWS Dus and 96 LIG DUs at S No. 370/1/B/1, 370/3/1, 370/3/2 at Mauje Chalisgaon, Dist Jalgaon

Location of proposed housing scheme on Google map



Construction of 108 EWS Dus and 96 LIG DUs at S No. 370/1/B/1, 370/3/1, 370/3/2 at Mauje Chalisgaon, Dist Jalgaon

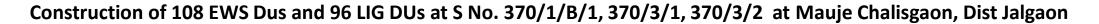


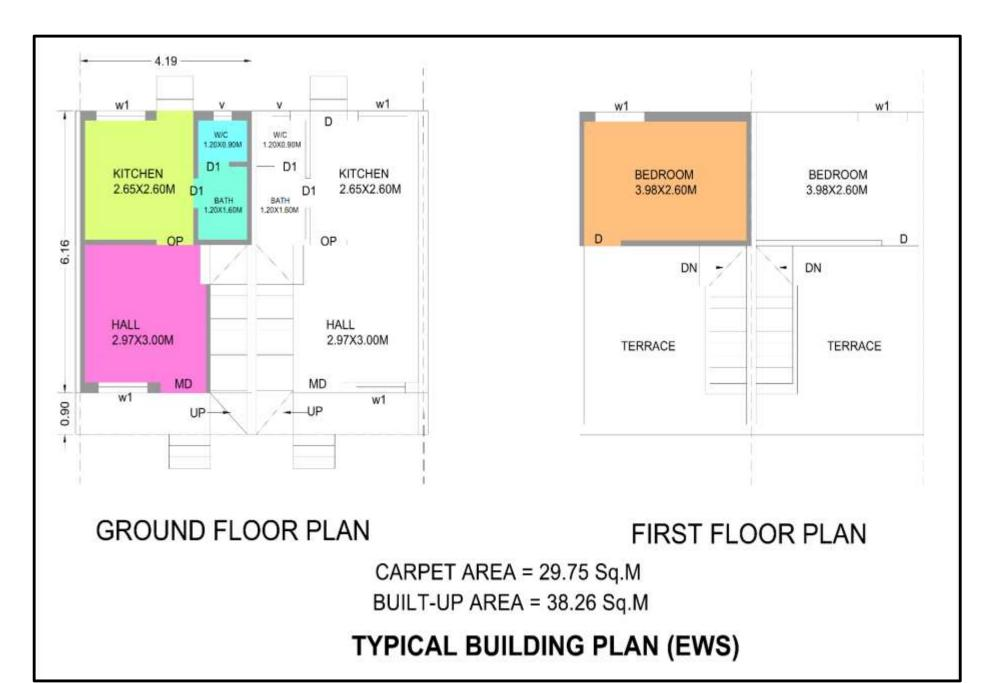
Distance from

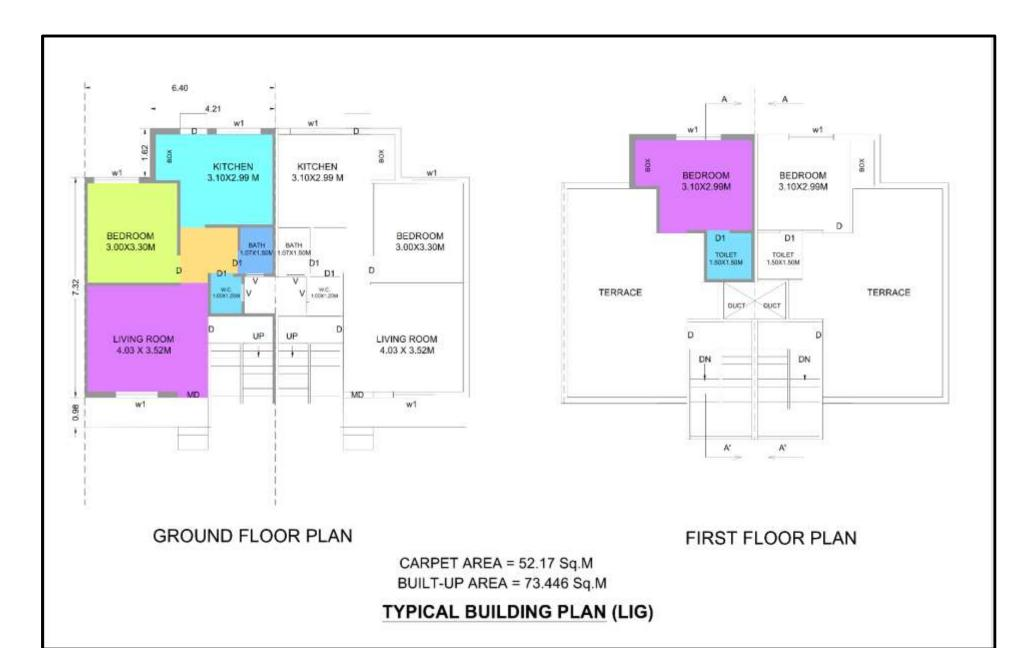
Bus stand- 2.50 km Railway station-3.00 km School-2.00 km Hospital-2.5 km Market-3.00 km

6.0 M WIDE PATHWAY AMENITY = 775.00 SQM 9.0 M WIDE ROAD LIG EWS YAWHTAY JOIN M 0.0 AMENITY = 550.00 SQM OPEN SPACE = 3481.32 SQM OPEN PLOT C-4 PATHWAY LIG 28 27 26 12 AMENITY = MIG 25 13 933.95 SQM 24 MIG 14 23 15 22 OPEN SPACE = 1130.78 SQM 21 17 20 18 19 C - 1C-2 C-3 OPEN PLOT = 992.76 SQM OPEN PLOT = 886.72 SQM 12 M. WIDE SERVICE ROAD CHALISGAON MALEGAON ROAD LAYOUT PLAN

Construction of 108 EWS Dus and 96 LIG DUs at S No. 370/1/B/1, 370/3/1, 370/3/2 at Mauje Chalisgaon, Dist Jalgaon







		Rs	. In Lakhs	
Gol	GoM	I/A	Benefici	
001	GUIVI	IJΑ	ary	
Charo	Sharo	Sharo	ury	

Name of Scheme	Name of City /)f Dus		-	ect Cost		Gol Share	GoM Share	I/A Share	Benefici ary Share
	Impl. Agency			Housing	Infra	Others	Total				Share
Construction of 108 EWS Dus and		EWS	108				725.8				
96 LIG DUs at S	ity	LIG	96								
No. 370/1/B/1, 370/3/1, 370/3/2	Buildcon LLP	MIG						162	108	0	455.8
at Mauje Chalisgaon, Dist	Chalisga on Dist.	HIG									
Jalgaon	Jalgaon.	Total	204	0.0	0.0	0.0	725.8				

	PROJE		FORM	ΛΑΤΙΟ	N					
Carpet Area sq.mt. Of EWS	29.75	Sale Pr	ice (wi	<u>th out G</u>	iovt. Gr	ant)		6.72		
Area of Land:		Sale Price (with Gol, GoM, ULB Grant) 4.22								
Ownership of Land:	land is owned	by proj	ect pro	oponant	-Suprea	ality Bui	ldcon l	LP.		
Reservation on Land:	Green zone	within	Sale P	rice Rat	e/Sq.m	. of CA				
	Municipal co	ouncil								
	Chalisga	on								
No. of EWS beneficiaries co	vered in the	Gen	SC	ST	OBC	Other	Total	Mir	ority	
project:										
Whether the provisions of Civ	ic infrastructur	re has b	been m	ade as p	ber app	licable	State n	orms/ C	PHEEO	
norms/ IS code / NBC?										
i) Water Supply (Yes / No)					٢	Yes				
ii) Sewerage (Yes / No)					١	Yes				
iii) Road (Yes / No)					١	Yes				
iv) Storm water drain (Yes / N	o)				١	Yes				
v) External Electrification (Yes	5 / No)	Yes								
vi) Solid waste management (Yes / No)				١	Yes				
vii) Any other, Specify)	-									

13 : Construction of 246 EWS, 54 LIG at plot no 10 and plot no 11, Gut no 94 (P), Chikhali, Pune

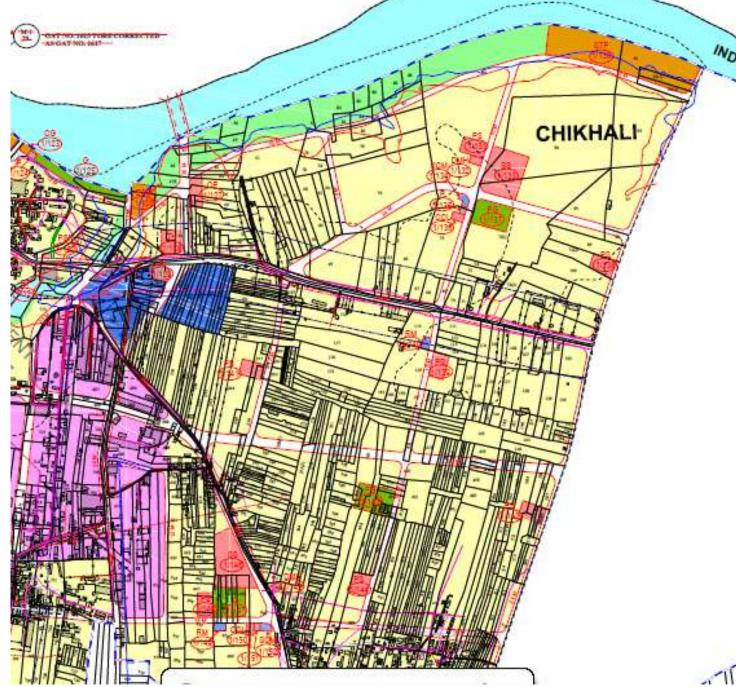
Satellite Imegery of the project site



Construction of 246 EWS, 54 LIG at plot no 10 and plot no 11, Gut no 94 (P), Chikhali, Pune

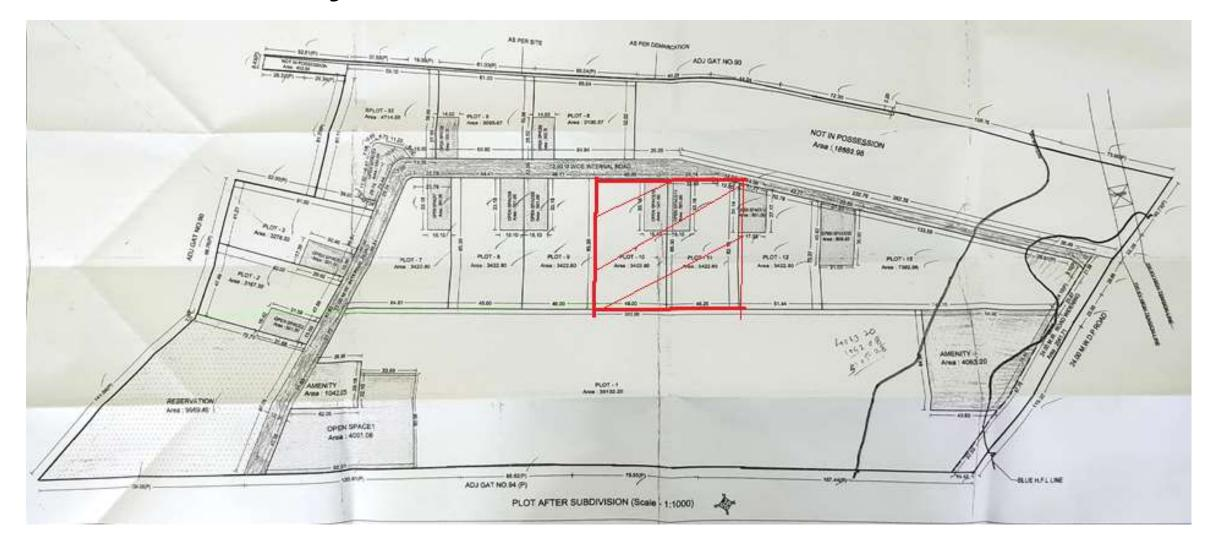
Land use Map 91 **CHIKHALI**³³ SS 97 PG /137 72(1) 75 99

Construction of 246 EWS, 54 LIG at plot no 10 and plot no 11, Gut no 94 (P), Chikhali, Pune



Chikhali DP

Sanctioned Layout Plan



Rs. In Lakhs Name of City Benefici Project Cost I/A Gol GoM Name of Scheme No. Of Dus ary Share Share Share Impl. Share Others Total Housing Infra Agency M/s Sai Construction of EWS 246 2561.9 246 EWS, 54 LIG Essen at plot no 10 and Develop LIG 54 plot no 11, Gut ers. no 94 (P), Pimpri MIG 369 246 0 1946.9 Chikhali, Pune Chinchw HIG ad Municip al Total 300 0.0 0.0 0.0 2561.9 Corporat

	PROJE	CT IN	FORM	ΛΑΤΙΟ	N							
Carpet Area sq.mt. Of EWS	23.96 Sq.mtrs to 29.41	Sale Pr	ice (wi	th out G	iovt. Gr	ant)		18.75 to	20.14			
Area of Land:	7847.6 Sq	47.6 Sq Sale Price (with Gol, GoM, ULB Grant)										
Ownership of Land:	Land is owned	nd is owned by Sai Essen Developer										
Reservation on Land: Residential Sale Price Rate/Sq.m. of CA												
No. of EWS beneficiaries co	vered in the	Gen	SC	ST	OBC	Other	Total	Mine	ority			
project:												
Whether the provisions of Civ norms/ IS code / NBC?	ic infrastructu	re has k	een m	ade as p	per app	licable	State n	orms/ CF	PHEEO			
i) Water Supply (Yes / No)					١	Yes						
ii) Sewerage (Yes / No)					١	ſes						
iii) Road (Yes / No)					١	ſes						
iv) Storm water drain (Yes / N	o)	Yes										
v) External Electrification (Yes		٢	Yes									
vi) Solid waste management (Yes / No)				١	Yes						
vii) Any other, Specify)												

14 : Construction of 376 EWS, 83 LIG at plot no 10 and plot no 11, Gut no 94 (P), Chikhali, Pune

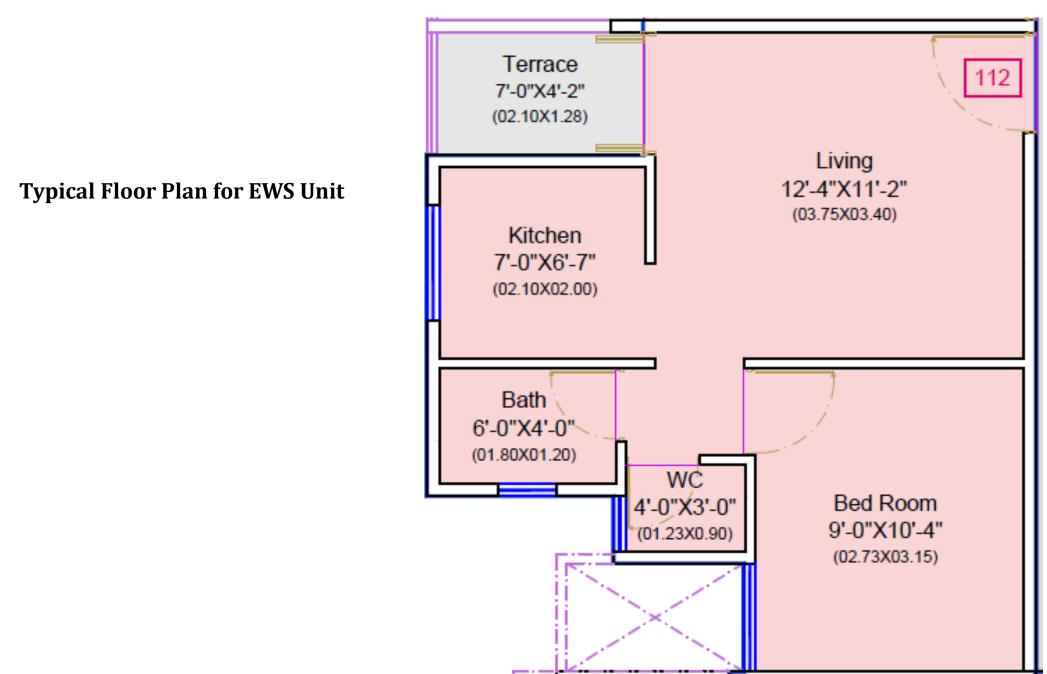
Satellite imagery



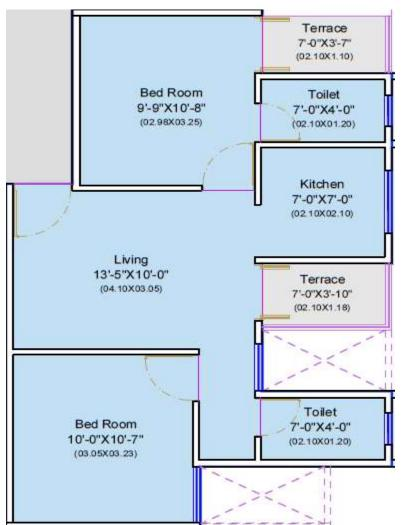
Landuse Map



Construction of 376 EWS, 83 LIG at plot no 10 and plot no 11, Gut no 94 (P), Chikhali, Pune



Construction of 376 EWS, 83 LIG at plot no 10 and plot no 11, Gut no 94 (P), Chikhali, Pune



Terrace 7"-0"X3"-7" (02.10X1.10) Bed Room Toilet 9'-9"X10'-8" 7'-0"X4'-0" (02.98X03.25) (02 10X01 20) Kitchen 104 7'-0"X7'-0" (02.10X02.10) Living 13'-5"X 10'-0" Terrace (04.10X03.05) 7'-0'X3'-10" (02.10X1.18) Toilet Bed Room 7'-0"X4'-0" 10-0"X10'-7" (02.10X01.20) (03.05X03.23)

Typical Floor Plan for LIG Unit

Name of Scheme//No. Of DusIntroduct costGolGolGolGolGolShare <th></th> <th>_</th> <th></th> <th></th> <th></th> <th></th> <th></th> <th></th> <th>-</th> <th></th> <th>113</th> <th></th>		_							-		113	
AgencyHousingInfraOthersIotalConstruction of 376 EWS, 83 LIG at plot no 10 and plot no 11, Gut (Chikhali, PuneM/s Sai EssenEWS3763920.6LIG NIG83Image: Sai and the s	Name of Scheme	City)f Dus		Proje	ect Cost				-	Benefici ary
Construction of 376 EWS, 83 LIG at plot no 10 and plot no 11, Gut 					Housing	Infra	Others	Total				Share
376 EWS, 83 LIG at plot no 10 and plot no 11, Gut no 94 (P),Essen LIGEWS3763920.03920.01000000000000000000000000000000000000												
376 EWS, 83 LIG Essen Image: Constraint of the sense of the s	Construction of	M/s Sai	F\N/S	376				3020 6				
at plot no 10 and plot no 11, Gut no 94 (P), Chikhali, PuneDevelop ers.LIG83Image: Second secon	376 EWS, 83 LIG	Essen		570				3920.0				
plot no 11, Gut ers. no 94 (P), Chikhali, Pune Pimpri All G G G G G G G G G G G G G G G G G G		Develop		83								
no 94 (P), Chikhali, Pune Pimpri Chinchw HIG de book of the book o	•			00								
Chikhali, Pune Pimpri Chinchw HIG ad 564 376 0 29 ad IIIIIIIIIIIIIIIIIIIIIIIIIIIIIIIIIIII	•		MIG									
Chinchw HIG ad Image: Chinchw	• •	Discourti							564	376	0	2980.6
ad ad	Chikhali, Pune		HIG									
Municip Total 459 0.0 0.0 3920.6 al		Municip	Total	459	0.0	0.0	0.0	3920.6				

Rs. In Lakhs

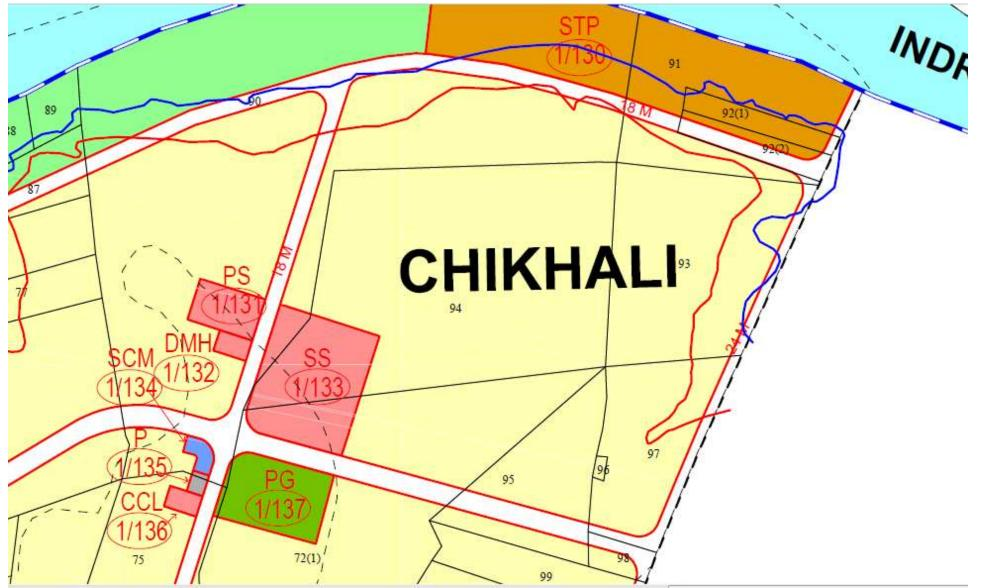
	PROJECT INFORMATION											
Carpet Area sq.mt. Of EWS	23.49 Sq.mtrs to 28.77 Sq.mtrs	Sale Pr	ice (wi	ith out G	iovt. Gra	ant)		16.26 to 17.64				
Area of Land:	12123.30 Sq Mtr	.23.30 Sq Mtr Sale Price (with Gol, GoM, ULB Grant)										
Ownership of Land: Land is owned by Sai Essen Developer												
Reservation on Land: Residential Sale Price Rate/Sq.m. of CA												
No. of EWS beneficiaries co	vered in the	Gen	SC	ST	OBC	Other	Total	Minority				
project:				<u>.</u>								
Whether the provisions of Civ norms/ IS code / NBC?	vic infrastructure h	as bee	n made	e as per	applica	ble Stat	e norm	ns/ CPHEEO				
i) Water Supply (Yes / No)					١	/es						
ii) Sewerage (Yes / No)					١	/es						
iii) Road (Yes / No)					١	/es						
iv) Storm water drain (Yes / N	0)	Yes										
v) External Electrification (Yes	s / No)	Yes										
vi) Solid waste management	Yes / No)				١	/es						
vii) Any other, Specify)												

15 : Construction of 232 EWS, 50 LIG at plot no 5 and plot no 6, Gut no 94 (P), Chikhali, Pune

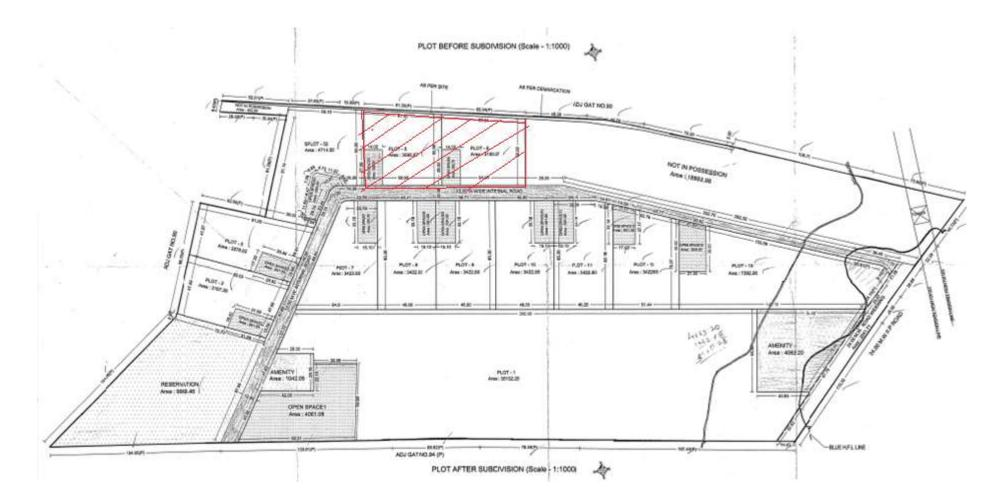
Satellite imagery



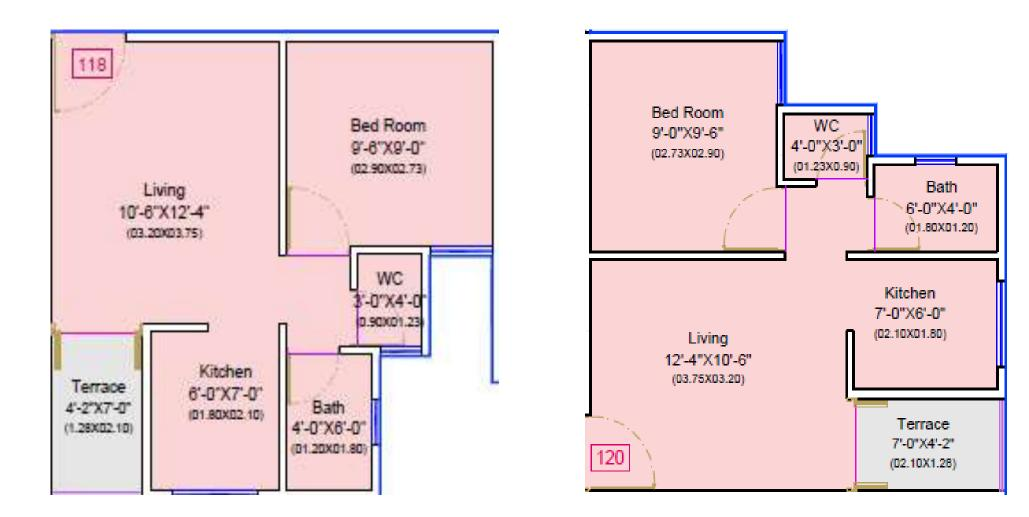
Landuse Map



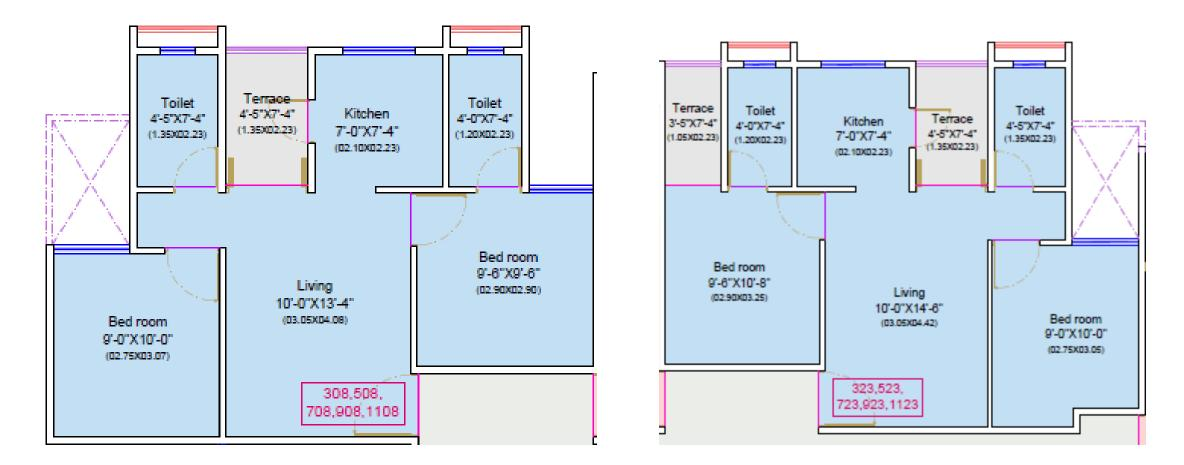
Sanctioned Layout Plan



Typical Floor Plan for EWS Unit



Typical Floor Plan for LIG Unit



										Rs	. In Lakhs
Name of Scheme	Name of City /		of Dus		Proje	ect Cost		Gol Share	GoM Share	I/A Share	Benefici ary
	Impl. Agency			Housing	Infra	Others	Total				Share
Construction of 232 EWS, 50 LIG	M/s Sai Essen	EWS	232				2435.55				
at plot no 5 and plot no 6, Gut no	Develop ers.	LIG	50								
94 (P), Chikhali,		MIG						348	232	0	1855.6
Pune	Pimpri Chinchw	HIG									
	ad Municip al	Total	282	0.0	0.0	0.0	2435.6				

	PROJEC	TINF	ORM	ATION	J						
Carpet Area sq.mt. Of EWS	Area sq.mt. Of EWS 25.41 Sq.mtrs to 27.44 Sq.mtrs 27.44 Sq.mtrs 21										
Area of Land:	6981.23 Sq Mtr	Sale Pr	ice (wi	ith Gol,	GoM, U	LB Gran	nt)				
Ownership of Land: Land is owned by Sai Essen Developer											
Reservation on Land: Residential Sale Price Rate/Sq.m. of CA											
No. of EWS beneficiaries co	vered in the	Gen	SC	ST	OBC	Other	Total	Minority			
project:											
Whether the provisions of Civ norms/ IS code / NBC?	vic infrastructure h	as beei	n made	e as per	applica	ble Stat	e norm	ns/ CPHEEO			
i) Water Supply (Yes / No)					١	′es					
ii) Sewerage (Yes / No)					١	′es					
iii) Road (Yes / No)					١	/es					
iv) Storm water drain (Yes / N	o)	Yes									
v) External Electrification (Yes	s / No)	Yes									
vi) Solid waste management (Yes / No)				١	′es					
vii) Any other, Specify)											

16 : Construction of 186 EWS, at Gat no 20B at Kapadgaon, Tal - Phaltan, Dist Satara

Construction of 186 EWS, at Gat no 20B at Kapadgaon, Tal - Phaltan, Dist Satara

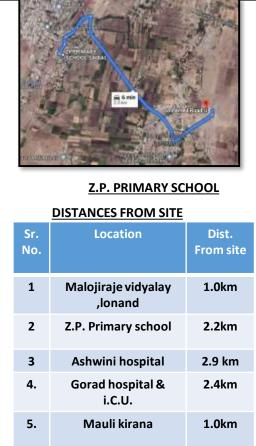


GOOGLE LOCATION, LONAND, DIST. SATARA.





ASHWINI HOSPITAL

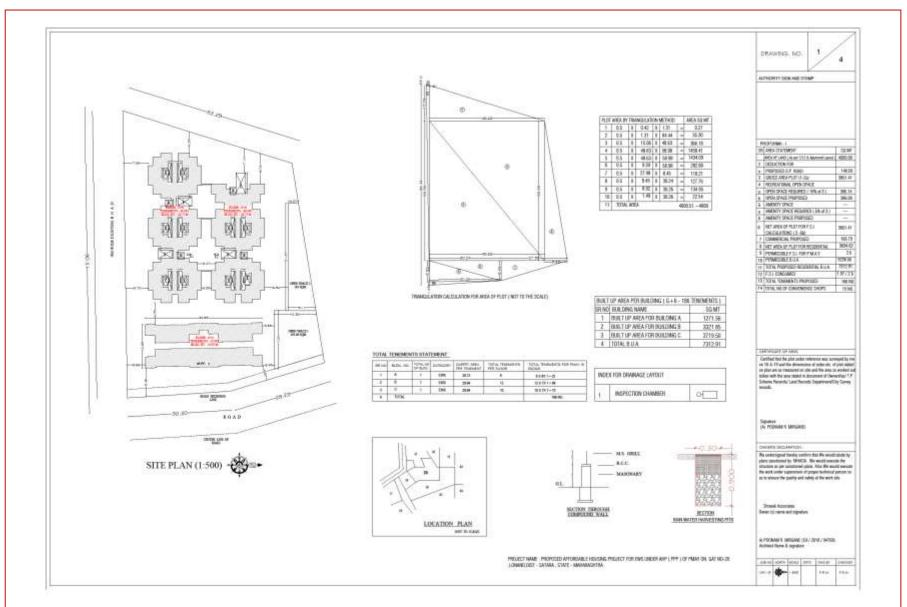




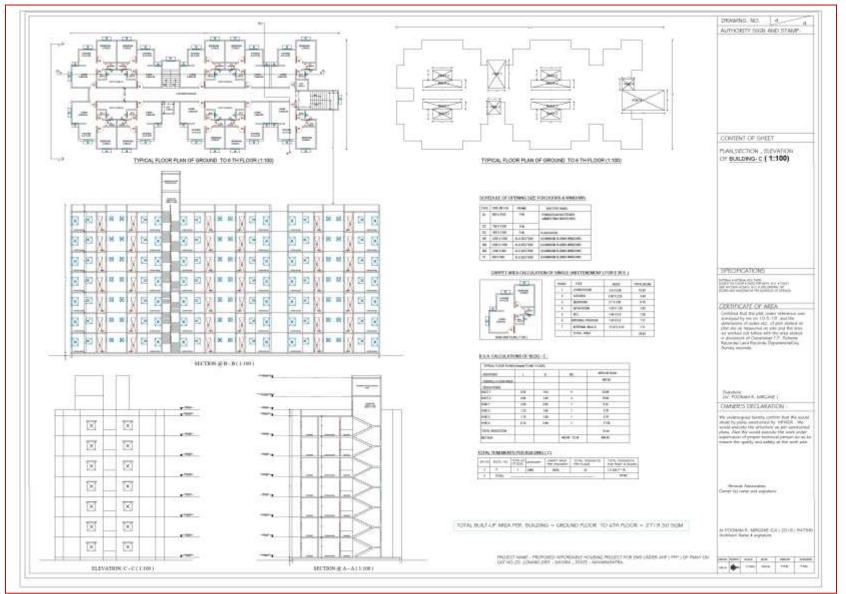
GORAD HOSPITAL & I.C.U.

MAULI KIRANA

Site PLAN :



FLOOR PLAN - TOWER 'C' :



										Rs	. In Lakhs
Name of Scheme	Name of City / Impl.)f Dus	Housing	Proje Infra	ect Cost Others	Total	Gol Share	GoM Share	I/A Share	Benefici ary Share
	Agency										
Construction of 186 EWS, at Gat	M/s Shravak	EWS	186				1685.45				
no 20B at Kapadgaon, Tal -	Associat es	LIG	0								
Phaltan, Dist	63	MIG						279	186	0	1220.5
Satara		HIG									
		Total	186	0.0	0.0	0.0	1685.5				

	PROJEC	TINF	ORM	ATION	J						
Carpet Area sq.mt. Of EWS	29.64 Sq. Mtr	Sale Pr	ice (wi	ith out G	ovt. Gra	ant)		9.06155914			
Area of Land:		Sale Pr	ice (wi	ith Gol, (GoM, U	LB Grar	nt)	6.56155914			
Ownership of Land:	nership of Land: Land is owned by Project propnent by way of POA and Development agreement.										
Reservation on Land: Residential Sale Price Rate/Sq.m. of CA Number of Third in the second secon											
No. of EWS beneficiaries co	vered in the	Gen	SC	ST	OBC	Other	Total	Minority			
project:				-	-						
Whether the provisions of Civ	vic infrastructure h	as beei	n made	e as per	applica	ble Stat	te norm	ns/ CPHEEO			
norms/ IS code / NBC?											
i) Water Supply (Yes / No)					١	/es					
ii) Sewerage (Yes / No)					١	/es					
iii) Road (Yes / No)					١	/es					
iv) Storm water drain (Yes / N	o)	Yes									
v) External Electrification (Yes	s / No)	Yes									
vi) Solid waste management (Yes / No)				١	/es					
vii) Any other, Specify)											

17 : Construction of 912 EWS Dus under AHP PPP at S.No. 98(p) 101, 102/2, 103(p), 81(p) at village titwala tal. Kalyan Dist Thane



Construction of 912 EWS Dus under AHP PPP at S.No. 98(p) 101, 102/2, 103(p), 81(p) at village titwala tal. Kalyan Dist Thane <u>SCHOOL</u> <u>HOSPITALS</u>

DISTANCES FROM SITE

Dist. From

site

850m

950m

1 km

Location

Podar jumbo kids

Kent valley

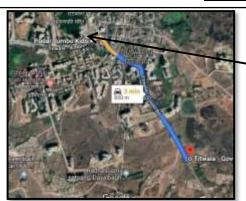
international school Kent public school

No.

1

2

3



PODAR JUMBO KIDS



KENT VALLEY INTERNATIONAL SCHOOL



KENT PUBLIC SCHOOL

ADDI BETRI KIN TI PLOIE SOM		A min 12 km	
Shree Maha Sahapati Hospital	the second	E-	A E
Cont.		- Zmin	10
The of the He	Lie	RZmin 1	D Treate
		5	A.E.

MAHA GANAPATI HOSPITAL



DISTANCES FROM SITE

Sr. No	Location	Dist. From site
1	Maha Ganapati Hospital	1.2 km
2	Siddheshwar Hospital	600m

SIDDHESHWARHOSPITAL

										Rs	. In Lakhs
Name of Scheme	Name of City /	No. C	of Dus		Proje	ect Cost		Gol Share	GoM Share	I/A Share	Benefici ary
	Impl. Agency			Housing	Others	Total				Share	
Construction of 912 EWS Dus	Sujeet Kumar	EWS	912				14943.1				
under AHP PPP at S.No. 98(p)	Jeet Prasad	LIG	0								
101, 102/2,	Singh	MIG						1368	912	0	12663.1
103(p), 81(p) at village titwala		HIG									
tal. Kalyan Dist Thane		Total	912	0.0	0.0	0.0	14943.1				

Construction of 912 EWS Dus under AHP PPP at S.No. 98(p) 101, 102/2, 103(p), 81(p) at village titwala tal. Kalyan Dist Thane

	PROJECT INFORMATION											
Carpet Area sq.mt. Of EWS		Sale Pr	ice (wi	th out G	Govt. Gr	ant)		15.02 & 17.75				
Area of Land:		Sale Pr	ice (wi	th Gol,	GoM, U	LB Grar	nt)	12.52 & 15.25				
Ownership of Land: Land is owned by Project Proponent												
Reservation on Land: Green Zone Sale Price Rate/Sq.m. of CA												
No. of EWS beneficiaries co	vered in the	Gen	SC	ST	OBC	Other	Total	Minority				
project:												
Whether the provisions of Civ norms/ IS code / NBC?	vic infrastructure h	as beei	n made	e as per	applica	ble Stat	te norm	ns/ CPHEEO				
i) Water Supply (Yes / No)					١	<i>Y</i> es						
ii) Sewerage (Yes / No)					١	ſes						
iii) Road (Yes / No)					١	ſes						
iv) Storm water drain (Yes / N	o)	Yes										
v) External Electrification (Yes	Yes											
vi) Solid waste management (Yes / No)				Ň	ſes						
vii) Any other, Specify)												

BLC Projects

SI. No.	ULB/IA	DISTRICT	DPR details	EWS Dus	Gol Share (Rs. Lacs)	GOM share (Rs. Lacs)	•	Beneficiary share (Rs. Lacs)	EWS Project cost (Rs. Lacs)	EWS Unit Cost (Rs. Lacs)	
1	Kopargaon Municipal Council	Ahmednagar	Construction of 68 EWS Dus in various locations in Kopargaon Municipal Council limits District Ahmednagar	68	102	68	0	237.84	407.84	5.99765	3.49765
2	Warud Municipal Council	Amravati	Construction of 151 EWS houses at various locations under BLC in Warud Municipal Council Limit District Amravati		226.5	151	48.71	596.6	1022.81	6.77358	3.95099
3	SHIRUR KASAR NAGAR PANCHAYAT	Beed	Construction of 498 EWS Dus under PMAY Scheme for Vertical -IV (BLC) at various location of Village Shirur Kasar District Beed	498	747	498	0	1289.82	2534.82	5.09	2.59
4	BEED MUNICIPAL COUNCIL	Beed	Construction of 989 EWS Dus under PMAY Scheme for Vertical -IV (BLC) at various location of Village Beed District Beed	989	1483.5	989	0	2567.44	5039.94	5.096	2.596
5	BEED MUNICIPAL COUNCIL	Beed	Construction of 910 EWS Dus under PMAY Scheme for Vertical -IV (BLC) at various location of Village Beed District Beed	910	1365	910	0	2362.36	4637.36	5.096	2.596
6	Ballarpur Nagar parishad (DPR NO 2)	Chandrapur	Construction of 49 EWS houses at various locationsunder BLC in Ballarpur Nagar parishad Limit.	49	73.5	49	0	165.8	288.3	5.88367	3.38367
7	Kalamnuri Mun. Council (DPR NO 3)	Hingoli	Construction of 404 EWS houses at various locationsunder BLC in Kalamnuri Municipal Limit.		606	404	0	1547.32	2557.32	6.33	3.83

SI. No.	ULB/IA	DISTRICT	DPR details	EWS Dus	Gol Share (Rs. Lacs)	GOM share (Rs. Lacs)	I/A share (Rs. Lacs)	Beneficiary share (Rs. Lacs)	EWS Project cost (Rs. Lacs)	EWS Unit Cost (Rs. Lacs)	Benef share /Unit (Rs. Lacs)
8	Sengaon Nagar Panchayat (DPR NO.2)	Hingoli	Construction of 297 EWS houses at various locationsunder BLC in Shengaon NagarPanchayat Limit.	297	445.5	297	0	1230.77	1973.27	6.644	4.144
9	CHOPDA MUNICIPAL COUNCIL	JALGAON	Construction of 135 EWS Dus under PMAY Scheme for Vertical -IV (BLC) at various location of Village Chopda, District Jalgaon	135	202.5	135	0	488.91	826.41	6.12156	3.62156
10	AMALNER MUNICIPAL COUNCIL	JALGAON	Construction of 400 EWS Dus under PMAY Scheme for Vertical -IV (BLC) at various location of Village Amalner, District Jalgaon	400	600	400	0	1494.5	2494.5	6.23625	3.73625
11	Kolhapur Municipal Corporation	Kolhapur	Construction of 100 EWS houses at various locations under BLC in Kolhapur muncipal Limit.	100	150	100	0	341.72	591.72	5.9172	3.4172
12	KAGAL MUNICIPAL COUNCIL	KOLHAPUR	Construction of 42 EWS Dus under PMAY Scheme for Vertical -IV (BLC) at various location of Village Kagal, District Kolhapur	42	63	42	5.18	153.84	264.02	6.28619	3.66286
13	NMR	Nagpur	Construction of 1789 EWS houses at various Villages in Kamptee Tahsil in NMR	1789	2683.5	1789	0	5573.34	10045.8	5.61534	3.11534
14	NMR	Nagpur	Construction of 367 EWS houses at various Villages in Parshioni Tahsil in NMR	367	550.5	367	0	1143.33	2060.83	5.61534	3.11534

Sl. No.	ULB/IA	DISTRICT	DPR details	EWS Dus	Gol Share (Rs. Lacs)	GOM share (Rs. Lacs)		Beneficiary share (Rs. Lacs)	EWS Project cost (Rs. Lacs)	EWS Unit Cost (Rs. Lacs)	Benef share /Unit (Rs. Lacs)
15	NMR	Nagpur	Construction of 122 EWS houses at various Villages in Kalameshwar Tahsil in NMR	122	183	122	0	380.07	685.07	5.61533	3.11533
16	NMR	Nagpur	Construction of 12 EWS houses at various Villages in Saoner Tahsil in NMR	12	18	12	0	37.38	67.38	5.615	3.115
17	NMR	Nagpur	Construction of 52 EWS houses at various Villages inKuhi Tahsil in NMR	52	78	52	0	162	292	5.61538	3.11538
18	NMR	Nagpur	Construction of 4855 EWS houses at various Villages in Mouda Tahsil in NMR	4855	7282.5	4855	0	15125	27262.5	5.61533	3.11533
19	NMR	Nagpur	Construction of 588 EWS houses at various Villages iin Hingna Tahsil in NMR	588	882	588	0	1831.82	3301.82	5.61534	3.11534
20	NMR	Nagpur	Construction of 1739 EWS houses at various Villages in Nagpur-NMRDA (Rural) Tahsil in NMR	1739	2608.5	1739	0	5417.57	9765.07	5.61534	3.11534
21	Nagpur Municipal Corporation (DPR NO 2)	Nagpur	Construction of 510 EWS houses at various locationsunder BLC in Nagpur Municipal Corporation Limit.	510	765	510	0	901.553	2176.55	4.26775	1.76775

SI. No.	ULB/IA	DISTRICT	DPR details	EWS Dus	Gol Share (Rs. Lacs)	GOM share (Rs. Lacs)	-	Beneficiary share (Rs. Lacs)	EWS Project cost (Rs. Lacs)	EWS Unit Cost (Rs. Lacs)	
22	Taloda Municipal Council	Nandurbar	Construction of 300 EWS Dus in various locations in Taloda Municipal Council limits District Nandurbar	300	450	300	0	1120.54	1870.54	6.23513	3.73513
23	Manmad Municipal Council (DPR NO 2)	Nashik	Construction of 254EWS Dus in various locations in Manmad Municipal Council limits.	254	381	254	0	947.6	1582.6	6.23071	3.73071
24	Sinnar Municipal Council		Construction of 145 EWS houses at various locations under BLC in Sinnar Municipal Council Limit District Nashik		217.5	145	0	516.92	879.42	6.06497	3.56497
25	DINDORI NAGAR PANCHAYAT	NASHIK	Construction of 80 EWS Dus under PMAY Scheme for Vertical -IV (BLC) at various location of Village Dindori, District Nashik	80	120	80	0	300.67	500.67	6.25838	3.75838
26	lgatpuri Municipal Council	Nashik	Construction of 61 EWS Dus in various locations in Igatpuri Municipal Council limit District Nashik	61	91.5	61	0	236.07	388.57	6.37	3.87
27	Talasari Nagar Panchayat	Palghar	Construction of 19 Dus under BLC component of PMAY (U) at Talasari Nagar Panchayat, Dist. Palghar	19	28.5	19	0	56.36	103.86	5.46632	2.96632
28	PMRDA (DPR No 2)	Pune	Construction of 626 EWS houses at various Villages in Haveli Taluka , Pune Dist.	626	939	626	0	1934.48	3499.48	5.59022	3.09022

SI. No.	ULB/IA	DISTRICT	DPR details	EWS Dus	Gol Share (Rs. Lacs)	GOM share (Rs. Lacs)	I/A share (Rs. Lacs)	Beneficiary share (Rs. Lacs)	EWS Project cost (Rs. Lacs)	EWS Unit Cost (Rs. Lacs)	Benef share /Unit (Rs. Lacs)
29	PMRDA (DPR No 3)	Pune	Construction of 745 EWS houses at various Villages in Purandar Taluka , Pune Dist.	745	1117.5	745	0	2302.21	4164.71	5.59021	3.09021
30	PMRDA (DPR No 4)	Pune	Construction of 59 EWS houses at various Villages in MULSHI Taluka , Pune Dist.	59	88.5	59	0	182.32	329.82	5.59017	3.09017
31	PMRDA (DPR No 5)	Pune	Construction of 1802 EWS houses at various Villages in VELHE Taluka , Pune Dist.	1802	2703	1802	0	5568.58	10073.6	5.59022	3.09022
32	Khanapur Nagar Panchayat	Sangli	Construction of 83 EWS houses at various locationsunder BLC in Khanapur Nagar Panchayat	83	124.5	83	0	304.57	512.07	6.16952	3.66952
33	Islampur Nagar Parishad (DPR NO 4)	Sangli	Construction of 454EWS houses at various locationsunder BLC in Islampur Municipal Limit.	454	681	454	68.66	1611.37	2815.03	6.20051	3.54927
34	Risod Nagar Parishad (DPR NO 1)	Washim	Construction of 100 EWS houses at various locationsunder BLC in Risod Municipal Limit.	100	150	100	0	235.147	485.147	4.85147	2.35147
35	Risod Nagar Parishad (DPR NO 2)	Washim	Construction of 150 EWS houses at various locationsunder BLC in Risod Municipal Limit.	150	225	150	0	353.126	728.126	4.85417	2.35417

AHP Project for correction in DPR

53 : Construction of 70 EWS DU's on S No.308(p) at Shirur Dist. PUNE

I		· · · · · · · · · · · · · · · · · · ·								· · · · · · · · · · · · · · · · · · ·						11
ULB/IA	Name of Project	CSMC Meeting no & date	DU's	s appro	oved		vised I appro		Land ownershi p	Reservatio n	GOI Share (Rs in Lacs)	GOMShare (Rs in Lacs)	Beneficiary share(Rs in Lacs)	I I/A Chare I		Cost per Unit(Rs in Lacs)
			EWS	LIG	MIG	EWS	LIG	MIG								
BOARD	of 70 EWS DU's on S	10 th Meeting Dt.22/7/201 8	168	112	56	70	0	0	MHADA PUNE	Residential	105.00	70.00	749.00	0	924.00	13.20
	TOTAL		168	112	56	70	0	0								

1. The DPR is scrutunised & recommended by CO/Pune Board.

2. Since the land received from Collector is 0.32 Hect as against demanded 1.0 Hect, the nos of Units are reduced.

3. Trunk infrastructure is available on site.

4. Reuired onsite infrastructure is considered in the DPR.

AHP/PPP Project for ratification of DPR

54 : Construction of 318 EWS DU's on S No 1141, Hissa No. at Mhaswad Tq Maan, Dist Satara

ULB/IA	Name Of Project	No & date of CSMC	DU's Ap as per p appr		LDU S Pror		Land ownership	Reservation	Score Obtained	EWS Project Cost (Rs in Lacs)	Cost per Unit(Rs in Lacs)
			EWS	LIG	EWS	LIG					
A B Pise & Co.	Construction	40 th Meeting	318	0	318	0	Land	Residential	74 out of	1733.00	Rs.6.36/- for
Mhaswad Dist	of 318 EWS	dt 28.11.2018					bearing Gut		100		158 1BHK &
Satara	DU's on S No						no 11 at				Rs.4.55/- for
	1141,Hissa No.						Mhaswad				1Rk
	at Mhaswad						Dist Satara				
	Tq Maan,Dist						is owned by				
	Satara						A B Pise &				
							Co.				

55 : Construction of 318 EWS DU's on S No 1141, Hissa No. at Mhaswad Tq Maan, Dist Satara

ULB/IA	Name Of Project	No & date of CSMC	DU's Ap as per p appr	rinciple	LDU S Pror		Land ownership	Reservation	Score Obtained	EWS Project Cost (Rs in Lacs)	Cost per Unit(Rs in Lacs)
			EWS	LIG	EWS	LIG					
	constriction of 1368 EWS Dus at village Turbhe, Plot No 36,sectorn 24 washi Navi Mumbai	Dated 24.07.2018	1368	0	1368		land is owned by project proponant - REHAB HOUSING PVT.LTD.	Residential	74 out of 90	43796.00	32.01

56 : Construction of 56 EWS and 104 LIG on Kh.No.147/1, Ph.No.15, Mouza-Bhilgaon, Tah.-Kamptee, Dist. -Nagpur

L											
ULB/IA	Name Of Project	No & date of CSMC	as per p	oproved orinciple oval	I DU S Pror		Land ownership	Reservation	Score Obtained	EWS Project Cost (Rs in Lacs)	Cost per Unit(Rs in Lacs)
			EWS	LIG	EWS	LIG					
		38 th Meeting	63	117	56	104			98 out of	642.88	11.48
Builders and	of 56 EWS and	Dated					owned by		100		
Developers	104 LIG on	26.09.2018					project				
	Kh.No.147/1,						proponant -				
	Ph.No.15 <i>,</i>						Bharamal				
	Mouza-						Builders				
	Bhilgaon <i>,</i> Tah						and				
	Kamptee, Dist.						Developers				
	-Nagpur										

57: Construction of 210 EWS and 390 LIG on Kh.No.21/1,21/3, Mouza-Ghotad Panjri, Tah. & Dist. -Nagpur

ULB/IA	Name Of Project		-	oproved orinciple roval	I DI LE PROD		Land ownership	Reservation	Score Obtained	EWS Project Cost (Rs in Lacs)	Cost per Unit(Rs in Lacs)
			EWS	LIG	EWS	LIG					
•		38 th Meeting	210	390	210	390			73 out of	2772.42	13.20
Infraventures	of 210 EWS	Dated					owned by		100		
	and 390 LIG	26.09.2018					project				
	on						proponant -				
	Kh.No.21/1,21						Green				
	/3, Mouza-						space				
	Ghotad Panjri,						Infraventur				
	Tah. & Dist						es				
	Nagpur										

58 : Construction of 128 EWS and 204 LIG on Kh.No.203/1A, Mauza-Yerkheda, Tah.- Kamptee Dist. -Nagpur

						-				
ULB/IA	Name Of Project	as per p	oproved orinciple oval			Land ownership	Reservation	Score Obtained	EWS Project Cost (Rs in Lacs)	Cost per Unit(Rs in Lacs)
		EWS	LIG	EWS	LIG					
	of 128 EWS	112	208	128	204	land is owned by project proponant - Royal Realities		73 out of 100	1441.28	11.26

59 : Construction of 210 EWS and 390 LIG on Kh.No.81/182, Mouza-Wagdhara, Tah.-Hingna Dist. -Nagpur

ULB/IA	Name Of Project	No & date of CSMC	DU's Ap as per p appr	-	I DI L'S Pror		Land ownership	Reservation	Score Obtained	EWS Project Cost (Rs in Lacs)	Cost per Unit(Rs in Lacs)
			EWS	LIG	EWS	LIG					
Paradise	Construction	38 th Meeting	126	234	128	232	land is	Residential	79 out of	1888	14.75
Associates	of 210 EWS	Dated					owned by		100		
	and 390 LIG	26.09.2018					project				
	on Kh.No.81/1						proponent -				
	82, Mouza-						Paradise				
	Wagdhara,						associates				
	TahHingna										
	DistNagpur										

60 : ANNUAL CAPACITY BUILDING PLAN OF MAHARASHTRA FOR 2019 -20

ANNUAL CAPACITY BUILDING PLAN FOR 2019-20 OF MAHARASHTRA

SR. No.	Activity	State Share (Rs. In Lakhs)	Central Share (Rs. In Lakhs)	Total (Rs. In Lakhs)
1	Establishment of SLTC	20.40	61.20	81.60
2	Establishment of CLTC	692.70	2078.10	2770.80
3	Trainings and workshops	0.00	20.00	20.00
7	TPQM	238.50	715.50	954.00
8	Social Audit	0.00	28.00	28.00
9	Geo-Tagging	0.00	357.36	357.36
Total (In I	_akhs)	951.60	3260.16	4211.76



Thank You !